## **Squaring the Circles in Panoramas Supplemental Material**

Lihi Zelnik-Manor<sup>1</sup> Gabriele Peters<sup>2</sup> Pietro Perona<sup>1</sup>

 Dept. of Electrical Engineering Califormia Institute of Technology Pasadena, CA 91125, USA
 Informatik VII (Graphische Systeme), Universitat Dortmund, Dortmund, Germany http://www.vision.caltech.edu/lihi/SquarePanorama.html

In this document you will find the uncropped version of the figures from the paper. They are in some sense more insightful but also more confusing.

# Perspective Stereographic Mercator Transverse Mercator Geographic Multi-Plane

Figure 1: **Spherical projections.** *There are many spherical projections. Each has its pros and cons.* 

## Mercator Transverse Mercator Geographic Geographic Multi-Plane

Figure 2: **Multi-Plane projection.** The Mercator projection captures the whole scene but bends lines. A single plane perspective projection is impossible in this case as the horizontal angle extends over 180°. The multi-plane projection provides a more compelling result and the discontinuities are unnoticeable (to remove any doubt, the actual building is straight).

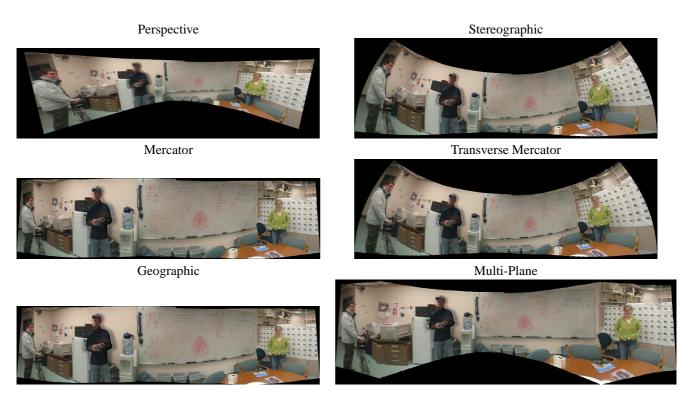



Figure 3: **Foreground Vs. Background.** The perspective projection distorts the people at large viewing angles. The Mercator projection keeps the people undistorted, but distorts the background. The Multi-Plane projection provides the most compelling result with no noticeable distortions in both foreground and background.



Figure 4: **Multi-Plane Multi-View.** The multi-plane projection rectified the background but the chair on the right got distorted. Using the Multi-View approach the chair is undistorted.

## Mercator






Figure 5: A standard perspective projection cannot cover the full field of view. This is fixed by using the multi-plane approach.

## Geographic







Figure 6: Another Multi-Plane Example.




Figure 7: **Vertical Panorama.** For wide angle panoramas, perspective cannot capture the full range, thus the photographers legs are excluded. Geographic distorts proportions (see how squashed the legs look). Mercator stretches the legs across the bottom. Transverse-Mercator captures both the sculpture and the photographer which suggests it is the best global projection option for narrow vertical panoramas. Multi-Plane does even better.